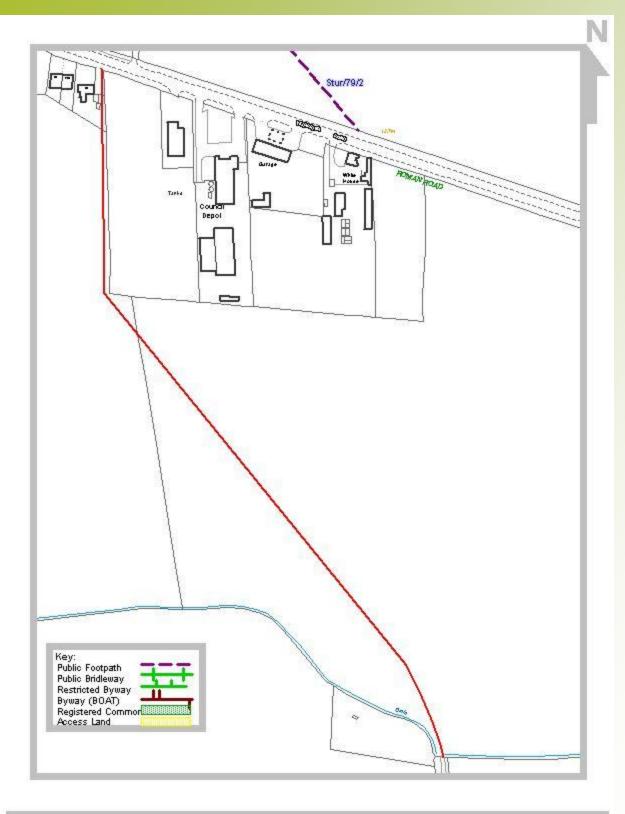
Definitive Map & Public Rights of Way Sub-Committee

Sturton by Stow DMMO 328







Rights of Way & Countryside Access R A Wills, Executive Director (Development Services) City Hall, Orchard Street, Lincoln LN1 1DN

Title: Ref:

Compiled by: Date:9 July 2012 SK894799 Scale 1:2379 Photo 1 – across Tillbridge Road facing south (route goes to the left of the double

garage).



Photo 2 - close up of area where route travels to the left of the garage.




Photo 3 – facing north the edge of the garage where the route would run.



Photo 4 – facing north the route travels to the right of the shed through the metal facing.



Photo 5 – facing south; the route to the right of the shed and through the shrub.



Photo 6 – facing north the route travels to the right of the picture next to the hedge and again through the shrub.



Photo 7 – facing south the route travels to the left of the photo and through the gate in the fence.



Photo 8 – facing south the route travels next to the hedge on the left



Photo 9 – facing east the route travels through the long grass






Photo 11 – photo of hedge in the approximate position where the route goes through



Photo 12 – facing north the route comes from the right and goes through the hedge



Photo 13 – facing north west the route travels approximately in the direction of the arrow through the field of wheat.

